CAMPING CAMPING in the EASTERN CAPE SPEND A FEW NIGHTS UNDER THE STARS



Yours to Explore



RECONNECT WITH NATURE

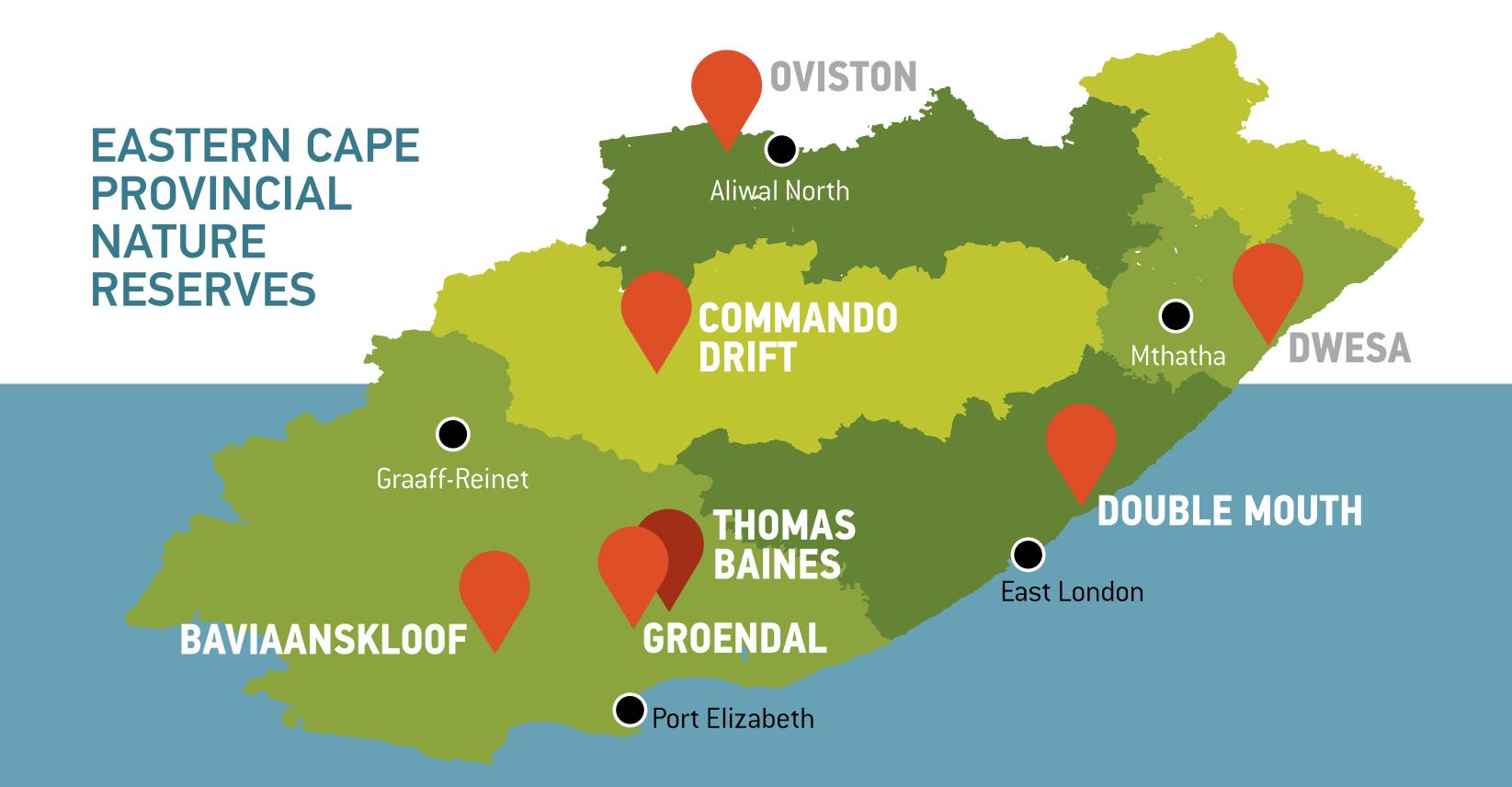
GO CAMP



WE ALL COULD DO WITH SPENDING A FEW NIGHTS UNDER THE STARS!

Not only is camping great fun, but it also allows us to reconnect to nature with loved ones. And what better way to do this than to explore the many camping options available at the Eastern Cape provincial nature reserves.

If you're not convinced that you're a camper, then take a look at its health-giving properties – for adults and children alike – and you'll be packing to GO CAMP!







BE HAPPY GO CAMP!

More sunlight, fresh air and increased physical activity help the body to create serotonin - that remarkable chemical that makes you happy! And who doesn't need a healthy dose of happiness right now?

KEEP YOUR BRAIN HEALTHY GO CAMP!

Yes, there are challenges associated with camping that involve problemsolving. How to pitch a tent or deal with situations when easy access to mod cons in familiar surroundings is not an option! New experiences, tackling new challenges and solving problems keeps your brain healthy.

EDUCATE CHILDREN GOCAMP!

Children are more confident finding




their way around a smartphone or iPad than they are navigating a nature trail. Leave the technology behind and help educate your children through the learning opportunities that camping at an Eastern Cape provincial nature reserve provides.

SLEEP BETTER GO CAMP!

Battling to sleep or wake up in the morning? Escape the artificial light of your computer and cell phone screens. Reset your biological clock by adjusting to the natural light-dark cycle. Not only will you feel so much better – you'll be much better company!





GET A VITAMIN D BOOST GO CAMP!

During lockdown, we spent too much time indoors. Camping in an Eastern Cape provincial nature reserve means more time in the sun. And more rays mean extra Vitamin D, so important for physical and mental health. (Take care to minimise the risk associated with too much exposure.)

GET EXERCISE GO CAMP!

All of those zoom calls and webinars have had you seated for too long! Escape unhealthy routine - get up, hit the road and go camp! Explore new surrounds and discover the wonder of exercise on a nature trail in an Eastern Cape provincial

nature reserve - some of the most scenic in South Africa.

From the exhilarating Wild Coast to magnificent Baviaanskloof, and all the natural wonders across the forests and valleys of the hinterland, the Eastern Cape provincial nature reserves' beautifully appointed and well-maintained camping and caravanning sites await you. GO CAMP!

SPECTACULAR SEA VIEWS, EASY BEACH ACCESS GO CAMP!







Nestled alongside the popular holiday town of Morgan Bay, just 50 minutes' drive from East London, Double Mouth Nature Reserve is one of the Eastern Cape's premier coastal camping destinations. Thirty beautiful camp and caravan sites enjoy spectacular sea views and easy access to both the beach and the Quko River Mouth, making this the ideal camp for fishing, diving and water sport enthusiasts. The adjacent estuary and lush forested dunes are home to a large number of bird species, while small game such as bushbuck, blue duiker, mongoose and vervet monkeys are frequent campsite visitors.

Remnants from the shipwreck - Santo Espiritu that ran aground in 1608 just off Black Rock between Haga-Haga - 'money cowries' (cowrie shells used as money to buy goods), carnelian beads (red in colour and were mined in India over a century ago) and Chinese blue and white Ming porcelain shards can be found in the shingle and sand at what has become known as 'Bead Beach', between Black Rock and the Quko River at Double Mouth.

RESERVE CONTACT DETAILS

Reserve Manager:

071 476 4418 | 087 286 6519

Double Mouth: 087 285 7385

CAMPSITE

Double Mouth Campsite:

30 sites Electrical points and ablution facility with hot water Carrying Capacity: 6 pax max Bathrooms: Ablution with hot water Electricity: Yes (provide own connection) Braai Facility: Yes Drinking Water: Yes



GPS COORDINATES 32°43'25.8"S | 28°18'50.4"E

PLACES OF INTEREST/ ATTRACTIONS

Morgan Bay Cliffs Gxara Village visits Climbing and abseiling Kei Mouth Morganville Motorcycle Museum Golf at Kei Mouth Country Club Cape Morgan Lighthouse Bushbuck Trail Bowls at Morgan Bay Bowling Green Wild Coast Horseback Adventures Pont at Kei River Morgan Bay Hotel Miarestate Haga Haga Double Mouth Photo Frame

Cellular Reception: Yes (close to office) Wheelchair Access: No

DAY VISITOR FACILITIES

On-site parking Picnic site with braai facilities Ablution blocks

ACTIVITIES

Camping Caravanning Hiking Picnicking Bird watching



Fishing Swimming Surfing Canoeing Conferencing



Cape gannet White-breasted cormorant Cape cormorant Reed cormorant Grey heron Black-headed heron Little egret Cattle egret Hadeda ibis Cape vulture Kelp gull African wood owl Spotted eagle owl African grass owl Barn owl African fish eagle Jackal buzzard

ANIMALS

Bush Pig Bushbuck Blue duiker Mongoose Vervet monkey Clawless otter Dolphin Whale Porcupine Rock dassie Blue-backed jackal Rock monitor lizard Great white shark



PLANTS

Wild banana (Ikhamanga) Milkwood (Umntunzi) Sweet thorn (Umnga) Fig tree (Umthombe) Wild date palm (Isundu) Coastal silver oak (Igqange) Cat thorn claw tree (Ispingo) African potato (Inongwe)





DIRECTIONS

80km from East London, via N2 and R349 229km from Mthatha, via N2 and R349 240km from Queenstown via N6, R63, N2 and R349

PERMITS REQUIRED

Fishing permit (from post office) Day visit and overnight permit (receipt)

CLOSEST TOWNS

Morgan Bay: 5km Kei Mouth: 14km East London: 90km Mthatha: 213km Queenstown: 240km Port Elizabeth: 400km

RECOMMENDED VEHICLE

2x4 or 4x4 Sedan



NATURE LOVER'S PARADISE GO CAMP!




A UNESCO World Heritage Site as well as a Cape Floristic Region protected area, Baviaanskloof (Valley of the baboons) is a magnificent mountain kingdom spanning 2 040km, boasting seven of South Africa's nine biomes – fynbos, forest, grassland, succulent Karoo, Nama-Karoo, subtropical thicket and savannah.

At the eastern entrance to the reserve is the World Heritage Site Interpretive Centre with dedicated displays that showcase the reserve. Guides are on hand to show visitors around the centre and explain all about the rich biodiversity, cultural heritage and natural wonders that make Baviaanskloof one of the most spectacular regions in the country.

In addition to the scenic splendour of the region, Baviaanskloof is fast gaining recognition as one of South Africa's premier adventure destinations. Traversing this reserve by 4x4 or on mountain bike (permission and support vehicle required), up rugged mountain passes, through rivers and across the plateau, is an unforgettable true wilderness experience.

RESERVE CONTACT DETAILS

Komdomo Office: 087 286 6494 Senior Reserve Manager: 079 496 7979





GPS COORDINATES 33°39'47.2"S | 24°32'29.2"E

CAMPSITES

Komdomo Campsite (3-Star):

27 sites (Groot River) Carrying Capacity: 6 pax max Bathrooms: 2 ablutions Electricity: Yes Braai Facility: Yes (bring grid) Drinking Water: Yes Cellular Reception: No Wheelchair Access: No

Rooihoek Campsite:

6 sites (Kouga Dam region) Carrying Capacity: 6 pax max Bathrooms: Long drop Electricity: No Braai Facility: Yes (bring wood) Drinking Water: Yes Cellular Reception: No Wheelchair Access: No

Doodsklip Campsite:

5 sites Carrying Capacity: 6 pax max Bathrooms: Long drop Electricity: No Braai Facility: Yes (bring grid & wood) Drinking Water: No (bring own) Cellular Reception: No Wheelchair Access: No





DAY VISITOR FACILITIES

Komdomo picnic area & bird trail Grasnek lookout point World Heritage Interpretive Centre Smitskraal picnic area Poortjies waterfall walk Combrink Pass lookout point Bergplaas Plateau lookout

ACTIVITIES







PLACES OF INTEREST/ ATTRACTIONS

Kouga Dam Sarah Baartman gravesite - Hankey Fig tree forest at Baviaanskloof Padlangs Grootriverpoort **Tolbos Farm Stall** Vero's craft shop Willowmore Karoo Farm Tour Makkedaat Caves Largest sundial in Africa

Camping Bird watching Swimming Cycling Wildlife photography Guided tour of World Heritage Centre Guided walk to San rock-art Wilderness self-drive along the R332 Cable way at Holgat pass lookout point Hiking:

- Bergplaas Hiking Trail to Pete's Pools
- Poortjies Waterfall Trail
- Komdomo River Trail
- Magpeek Hiking Trail

2nd largest in Southern Hemisphere - Hankey







PLANTS



BIRDS

Hottentot buttonquail Blue crane Knysna woodpecker Crowned eagle Black harrier Orange-breasted sunbird African fish eagle Knysna turaco

ANIMALS

Eland Kudu Cape buffalo Klipspringer Cape mountain zebra Bushbuck Leopard Mountain reedbuck Red hartebeest Baboon Vervet monkey Duiker Grysbok **Grey Rhebok** Aardvark Aardwolf Cape Clawless Otter Honey Badger **Bush Pig** Leopard **Bat-eared Fox** Caracal

Protea Erica Cedar Pre-historic cycad Giant Outeniqua yellowwood 70 succulent species





DIRECTIONS

234km from Knysna, via N2 and N9
207km from Graaff-Reinet, via N9
120km from Port Elizabeth, via N2, R75, R329 and R332
548km from East London, via N2, R75, R329 and R332

PERMITS REQUIRED

Entrance & Activity permits (camping/day visit/drive through).

CLOSEST TOWNS

Patensie to Komdomo office 35km Humansdorp 79km Jeffrey's Bay 107km Port Elizabeth 120km Willowmore to Western Gate 149,5km

RECOMMENDED VEHICLE

2x4 or 4x4 (No quad bikes or motocross bikes allowed).



MOUNTAINS, STREAMS, RAVINES & MOST POPULAR HIKING SPOT GO CAMP!



The 45 000ha Groendal wilderness area protects the water catchment of the Swartkops River (KwaZungha River) and forms part of the spectacular Baviaanskloof World Heritage Site. Although it is situated just 50km from central Port Elizabeth, it is characterised by unspoiled landscape including deep kloofs, gushing streams, ravines and crystal-clear pools. At the centre of the reserve is the tranquil Groendal Dam. Encompassed by the towering Groot Winterhoek Mountain Range, the reserve was first proclaimed a wilderness area in 1976, making it one of the oldest protected areas in the Eastern Cape. Groendal is important to our cultural heritage, as the protected San rock-art in the area provides an invaluable record of the earliest inhabitants of this region.

Groendal is one of the most popular hiking destinations in the Nelson Mandela Bay area. The predominantly fynbos vegetation is home to a diverse range of bird and animal species.

RESERVE CONTACT DETAILS

Groendal Office: 087 086 2499 Reserve Manager: 071 609 1383 Section Ranger (alternative): 073 378 4324



CAMPSITES

Rooikrans Campsites (3-Star):

8 sites Bathrooms: Yes Electricity: Yes Braai Facility: Yes Drinking Water: No Cellular Reception: No Wheelchair Access: No



GPS COORDINATES 33°40'37.5"S | 25°12'45.2"E

PLACES OF INTEREST/ ATTRACTIONS

Drostdy Museum - Uitenhage Auto Pavilion Museum - Uitenhage Island Nature Reserve Addo Elephant Park Baviaanskloof World Heritage Site Rock-art / Kwa-Zunga catchment Addo Elephant National Park

DAY VISITOR FACILITIES

Picnic site with braai facilities Lapa

ACTIVITIES

Camping Picnicking San rock-art Old graves and monument Hiking:

- 16km Blindekloof Trail to Crystal Cavern Pool & short 4km circular trail
- 32km Upper Blindekloof Trail (advanced
 - 2 days sleep tent or cave)

Zipline and quadbike in Addo Baviaanskloof World Heritage Site



Emerald Pool Trail to Groendal Dam (cross Swartskop River to Eel Cave)
Dam Trail through riverine forest along KwaZunga River through Aquilakloof

BIRDS

Buttonquail Fish eagle Knysna turaco Francolin Partridge Yellow-billed duck Black duck

ANIMALS

Baboon Common duiker




PLANTS

Fynbos Indigenous forest Valley bushveld scrub Sneezewood (Ptaeroxylon Obliquum) Pork bush (Portulacaria Afra) Big karee thorn (Lycium Astrinum) Bitter aloe (Aloe Ferox) Cycads Real yellowwood (Podocarpus Latifolius) White stinkwood (Celtis Africana) White ironwood (Vepris Undulata)

Cape grysbok Bushbuck Grey rhebok Mountain reedbuck







EMERGENCY NUMBERS

SAPS: 041 996 3438 / Ambulance: 10177 Search and Rescue: 072 324 4985 | 073 755 2250 Emergency Automobile Service: 0800 003 066

DIRECTIONS

19km from Uitenhage, via Doornhoek Rd 60km from Port Elizabeth via R75, Doornhoek Rd 265km from Knysna, via N2 305km from East London, via N2

PERMITS REQUIRED

Entrance permit / Activity permit / Accommodation permit

CLOSEST TOWNS

Uitenhage 10km Port Elizabeth 50km

RECOMMENDED VEHICLE

All types of vehicles



A RANGE OF HIKING TRAILS THROUGH THICK COASTAL FOREST GO CAMP!





Straddling the impressive, 140km Mbhashe River on the Wild Coast, the Dwesa and Cwebe Nature Reserves are situated in one of the Eastern Cape's most unspoilt coastal conservation areas. Birdlife at these reserves is truly incredible. More than 200 terrestrial and coastal species have been recorded including the globally threatened spotted ground thrush, which breeds here. The coastal mangroves hold the only protected breeding population of mangrove kingfisher in South Africa. Featuring a range of low-, medium- and high-impact hiking trails through thick coastal forest, this is the ideal setting for visitors wanting to get back to nature.

While similar in vegetation, the two reserves nonetheless have individual identities. Dwesa, the larger of the two, features a bigger variety of game, while Cwebe boasts a more diverse habitat, from forest and grassland to lush mangroves.

A short walk through the dune forest reveals a perfect, unspoiled shelly beach with fascinating rock pools. The campsite is sheltered by the forest and bluff. Spectacular

views from Kobole Point and of the nearby waterfall are definite highlights.

RESERVE CONTACT DETAILS

Admin Office: 087 286 6536

Reserve Manager: 079 496 7923

CAMPSITE

Dwesa Campsite:

40 sites Carrying Capacity: 6 pax max Bathrooms: 1 ablution & bush showers Electricity: No Braai Facility: Yes Drinking Water: Yes Wheelchair Access: No

No campsites at Cwebe.



GPS COORDINATES 32°15′14.9″S | 28°52′36.5″E

ACTIVITIES

Swimming Hiking Mountain biking Bird watching Camping & caravanning Fishing Forest walks Cycling Guided and non-guided game viewing (only designated private tour guide)

DAY VISITOR FACILITIES

Braai site



Explore:

- O'Bell Shipwreck site (1916)
- Mbashe River Estuary
- Kobolo Viewpoint game viewing
- Dwesa Point game viewing
- Magonya Hills whale & dolphin watching
- Mendu point whale & dolphin lookout
- Mbanyana Falls (Cwebe)
- Coastal indigenous forest

PLACES OF INTEREST/ ATTRACTIONS

Nqabara River Mouth

King Hintsa gravesite Collywobbles Cape vulture colony

BIRDS

Spotted ground thrush Red-necked spurfowl Lemon dove Trumpeter hornbill Crowned hornbill Knysna turaco Olive woodpecker Forest buzzard Crowned eagle **Rufous-breasted** sparrowhawk African wood owl African black oystercatcher Narina trogon Kelp gull Black headed heron Mangrove kingfisher

ANIMALS

African buffalo Burchell's zebra Eland Crocodile Blue duiker Caracal Spotted genet Black backed jackal Dolphin Whale



PLANTS

Coastal coral tree Big num-num Cape box Common cabbage tree Forest num-num Natal box Stink ebony Forest false nettle Forest iron plum Real yellowwood Cape plane Common yellowwood Quinine tree **River euphorbia** White milkwood Sweet thorn Red pear Forest bushwillow Cross berry Red-stem corkwood Dog ash Woolly cape bush Dog plum Forest knob wood Small bone-apple Spiny gardenia Weeping bride's bush Bitter aloe Red beech Cape ape Laburnum Skunk bush Dune myrtle Cheesewood



Large-leaved dragon tree



EMERGENCY NUMBERS

Police Station: 047 576 9296 Madwaleni Hospital: 047 564 1207

DIRECTIONS

80km from Idutywa, via R408 160 from Mthatha, via N2 and R408 233km from East London, via N2 and R408

PERMITS REQUIRED

Entry permit Fishing permit (subsistence and recreational-catch and release fishing is allowed) Cycling, birding and hiking permit Transport permit (for hunting clients) Hunting permit and hunting license (for hunting clients) Threatened or Protected Species permit for the hunting of African buffalo

CLOSEST TOWNS

DWESA: Willowvale 50km / Idutywa 80km / Mthatha 160km East London 230km / Port Elizabeth 550km CWEBE: Mthatha 104km

RECOMMENDED VEHICLE

2x4 or 4x4



RUSTIC CHARM ON THE BANKS OF SETTLERS DAM GO CAMP!



Just 12km outside Makhanda, Thomas Baines Nature Reserve is an ideal

destination for those wanting to explore the rich historical, cultural and geological history of South Africa's famed Frontier Country. Originally established as a municipal nature reserve in 1961, it was declared a provincial nature reserve in 1980. The reserve comprises a number of farms bordering and incorporating Howison's Poort Reservoir and Settlers Dam – both important water sources for Makhanda.

The 1 000-hectare reserve teems with birdlife, and the 15kms of dirt tracks make for excellent game drives, nature walks and mountain biking. Look out for eland, zebra, red hartebeest, warthogs and monkeys as you negotiate the reserve's lush fynbos and Albany thicket landscapes. Scenic but basic, non-powered campsites on the banks of Settlers Dam offer a rustic charm, in close proximity to excellent fishing, sailing and hiking sites.

The reserve is named after the famous 19th century artist, who left a valuable record of the rich diversity of flora and fauna in the region, including the now extinct Quagga.

RESERVE CONTACT DETAILS

Reserve Manager: 079 496 7979

Section Ranger: 079 423 3492

Office: 087 285 7399 / 7398 / 7397

CAMPSITE

Settlers Dam Campsite (3-Star):

5 sites Carrying Capacity: 6 pax max Bathrooms: Ablutions Electricity: Yes Braai Facility: Yes (bring wood) Drinking Water: Yes Cellular Reception: Yes Wheelchair Access: Yes



GPS COORDINATES 33°39'47.2"S | 24°32'29.2"E

ACTIVITIES

Bird watching Hiking Cycling Camping Picnicking Teambuilding Self-drive game viewing Fishing Canoeing (bring own canoe & safety gear)

DAY VISITOR FACILITIES

Picnic site Conference hall

PLACES OF INTEREST/ ATTRACTIONS

Makhanda - Host: National Arts Festival Albany Museum Observatory Museum Settlers Monument Sunshine Coast - beautiful beaches



BIRDS

African fish eagle Crowned eagle Jackal buzzard Knysna turaco Fiery-necked nightjar Trumpeter and crowned hornbill Black and grey cuckoo-shrike Fork-tailed drongo Wagtail Starling Flycatcher Malachite sunbird **Canary species** Weaver species **Bulbul species** Honeyguide species Woodpecker species Swallow species **Dove species** Cuckoo species **Owl species**

ANIMALS

Warthog Vervet monkey Blue duiker Aardwolf Eland Kudu Red hartebeest Mountain reedbuck Common duiker Wildcat Plains zebra




PLANTS

Kowie Thicket Bhisho Thornveld Suurberg Shale Fynbos Suurberg Quartzite Fynbos Southern Mistbelt Forest Xeric Kaffrarian Thicket (Valley Bushveld), Xeric Succulent Thicket (Succulent Valley Bushveld), Riparian Forest Riparian Thicket

Grassy Fynbos Grassveld and Bush Clump Savannah



SPECTACULAR CLIFFS, NUMEROUS HIKING TRAILS, DIRECT ACCESS TO DAM GO CAMP!



Roughly 60km from Cradock, in the heart of Eastern Cape hinterland, lies the Commando Drift Nature Reserve with its central geographical feature, the impressive Commando Drift Dam. Fed by four rivers, the dam ensures an abundance of wildlife, including the endangered mountain zebra. Among the most striking features of the reserve is a series of spectacular dolerite and sandstone cliffs, as well as numerous popular hiking and off-road trails, including the Bushman and Endurance hiking trails and Palingkloof jeep track.

A great biking destination, the mountain bike trail has a circular route and a number of alternative trails. It is fairly easy, but includes some challenging hills, rocky terrain and a few devil thorns!

The reserve offers scenic chalets, campsites and direct lake access, making this a great option for the avid fisherman. Snow has been recorded in the surrounding mountains in winter months, so be prepared for cold!

RESERVE CONTACT DETAILS 087 286 6404



CAMPSITES

Commando Drift Campsite:

2 sites

Commando Drift Caravan Park:

2 sites Carrying Capacity: 6 pax max Bathrooms: 1 ablution Electricity: Yes Braai Facility: Yes (bring grid)



GPS COORDINATES 32°04'37.4"S | 26°01'46.4"E

PLACES OF INTEREST/ ATTRACTIONS

Cradock - Schreiner House Olive Schreiner Museum Golf Club Tarkastad - 4x4 trail Commando Drift Dam Rock-art Bushman Trail

Drinking Water: Yes Cellular Reception: Poor Wheelchair Access: No

DAY VISITOR FACILITIES

Picnic site with braai facilities Fishing

ACTIVITIES

Hiking Bushman Trail (6km) Endurance Trail (28km circular) Fishing Boating (own boat) Self-drive game viewing Camping Picnicking Hunting Birding Rock-art paintings Cradock Four Garden of Remembrance in Lingelihle Mountain Zebra National Park Tarkastad rock engravings in Grootvlei Tarkastad War Memorial



BIRDS

Blue crane Hadeda ibis White-necked raven Black crow Olive thrush Red-winged starling African fish eagle Cape turtle dove Egyptian goose

ANIMALS





Black wildebeest (White-tailed gnu) Cape mountain zebra Bontebok Ostrich Kudu Aardvark Warthog Springbok Steenbok Grey rhebok Black-backed jackal Porcupine Springhare Rock hyrax Caracal Common duiker

PLANTS

Sweet thorn Blue bush Glossy currant Bitter aloe (Aloe Ferox) Kei apple





EMERGENCY NUMBERS

Police: 10111 Emergency Services: 10177 Cradock Hospital: 048 881 2123

DIRECTIONS

60km from Cradock, via R61 51km from Tarkastad, via R61 289km from Port Elizabeth, via N10 307km from East London, via N6, R61

PERMITS REQUIRED

Threatened or Protected Species (TOPS) permit Hunting permit Fishing permit (available at reserve office)

CLOSEST TOWNS

Cradock 55km Tarkastad 35km Queenstown 125km

RECOMMENDED VEHICLE

2x4 or 4x4



OVISTON NATURE RESERVE BUCK- & BIRD-RICH KAROO LANDSCAPE ON THE BANKS OF GARIEP DAM GO CAMP!





Initially established to preserve the False Upper Karoo vegetation and to support a breeding programme for buck, the 16 000ha reserve is one of the Eastern Cape's best-kept secrets. It is a secluded, peaceful reserve situated on the southern shores of the Gariep Dam – South Africa's largest standing body of fresh water. A visit to the quiet waterside village of Oviston in the Little Karoo is well worthwhile - spend afternoons fishing and boating on the dam and enjoy a self-drive game drive through this awesome reserve. The Karoo climate is characterised by blazing hot days, followed by cool evenings and extraordinary sunsets. The landscape of wide-open grasslands, little 'koppies' and deep blue skies is a photographer's dream.

Gariep Dam is perfect for watersports, boating and swimming and is an excellent fishing destination. Anglers can hope to land Largemouth Yellowfish, Orange River Mudfish, Moggel and Sharptooth Catfish. The highlight of a day at the reserve is a sunset cruise on the peaceful dam.

RESERVE CONTACT DETAILS

Office: 087 285 7390

Reserve Manager: 066 484 8364 Fax: 087 287 9293

CAMPSITE

Ihodi Campsite (3-Star):

2 sites Carrying Capacity: 4 pax max Bathrooms: 1 ablution Electricity: No Braai Facility: Yes (bring wood) Drinking Water: Yes Cellular Reception: Yes Wheelchair Access: No



GPS COORDINATES 30°36′51.0″S | 25°54′40.9″E

INTEREST/ ATTRACTIONS

Gariep dam wall Bethulie railway bridge Oviston tunnel Anglo Boer War sites Orange fish tunnel Philippolis Old Jail Jobhuis - contemporary art Blokhuis

DAY VISITOR FACILITIES

Ihodi Campsite Game viewing routes Red hartebeest hills

ACTIVITIES

Fishing Cycling Birding Hiking Hunting (permit required)



PEACES OF

BIRDS

Verreaux's eagle Blue crane Steppe buzzard Helmeted guinea fowl Giant kingfisher African fish eagle Blue crane **Burchells starling** Pintailed whydah Secretary bird Blacksmith plover Pied crow House sparrow **Glossy starling** Yellow-eyed canary African hoopoe Grey heron Red bishop Red warbler Garden weaver Masked flycatcher Fiscal shrike Fiscal pigeon Rock spotted eagle owl Laughing dove Dikkop Spotted wagtail Cape crowned plover Bokmakierie Darter barbet Crested weaver Cape mousebird Cattle egret

ANIMALS

Buffalo Kudu Eland Burchells zebra Red hartebeest Black wildebeest Gemsbok Springbok Steenbok Mountain reedbuck Vervet monkey Chacma baboon Caracal Black backed jackal Aardvark Mongoose Blesbok Cape rabbit Springhare Bat-eared fox Porcupine Warthog Duiker Aardwolf African wild cat Meerkat Cape fox



PLANTS

Acacia karoo Wild lettuce Boetebos Doctylopsis Rooibessiebrak White goosefoot







Greater flamingo Kori bustard



EMERGENCY NUMBERS

Fire Brigade: 1023 SAPS Venterstad: 051 654 0091 Burgersdorp Hospital: 051 653 1881 Burgersdorp/Venterstad Ambulance: 10177

DIRECTIONS

130km from Aliwal North, via R701217km from Bloemfontein, via N1413km from East London, via N6440km from Port Elizabeth, via N10

PERMITS REQUIRED

Entry permit Transport permit (for hunting clients) Hunting permit and hunting license (for hunting clients) Threatened or Protected Species permit for the hunting/culling of black wildebeest

CLOSEST TOWNS

Venterstad 12km Bethulie 50km Gariep Dam 47km Steynsburg 77km Burgersdorp 70km Aliwal North 130km Colesberg 85km

RECOMMENDED VEHICLE

2x4 or 4x4 Sedan



RATES

RESERVE	SITE	NO. OF UNITS	CAPACITY/ UNIT	OFF-PEAK Rate	PEAK RATE
BAVIAANSKLOOF	Komdomo Campsite (3-Star)	27	6 persons max	R460/night	R482/night
BAVIAANSKLOOF	Rooihoek Campsite	6	6 persons max	R413/night	R437/night
BAVIAANSKLOOF	Doodsklip Campsite	5	6 persons max	R413/night	R437/night
COMMANDO DRIFT	Caravan Site	2 (with plug points)	6 persons max	R196/night	R220/night
COMMANDO DRIFT	Campsite	2 (with plug points)	6 persons max	R183/night	R207/night
DOUBLE MOUTH	Double Mouth Campsite	30	6 persons max	R271/night	R362/night
DWESA-CWEBE	Dwesa Campsite (3-Star)	40	6 persons max	R281/night	R305/night
GROENDAL	Rooikrans Campsite (3-Star)	8	6 persons max	R56/adult R26/child	R75/adult R32/child
OVISTON	Ihodi Campsite (3-Star)	2	4 persons max	R183/night	R207/night
THOMAS BAINES	Settlers Dam Campsite (3-Star)	5	6 persons max	R310/night	R335/night

BOOK ONLINE www.bookonline.ecpta.co.za

OR CONTACT RESERVATIONS +27 (0)43 492 0883/4



WHATSAPP +27 (0) 82 452 5078 EMAIL reservations@ecpta.co.za





Yours to Explore

